#### AGENDA DD 86 LANDOWNER MEETING JULY 17, 2019 AT 11:00 AM

- 1. Open Meeting
- 2. Approve Agenda
- Approve Claims For Payment

   Payment date of July 19, 2019

Documents:

#### PAYABLES-DRAINAGE PUBLICATION.PDF

- 4. Introductions/Attendance
- 5. Explanation Of Investigation Report

Documents:

#### DD86WO252 INVESTIGATION.PDF

- 6. Comments/Discussion
- 7. Possible Action
- 8. Other Business
- 9. Adjourn Meeting



# Hardin County

Drainage Claims with Pay Date of 7/19/2019

Description	Vendor	Amount
DD 22- Construction Phase	Clapsaddle-Garber Assoc	456.70
DD 78 - Investigation of ponding	Clapsaddle-Garber Assoc	365.20
DD 86 - Inv. outlet structure, trees and siltation	Clapsaddle-Garber Assoc	352.20
DD 9 - Hearing for Eng Rpt & Supp Eng Rpt for Main	Clapsaddle-Garber Assoc	1,118.80
DD 38 - Finalization of repair to lat 4	Clapsaddle-Garber Assoc	308.70
DD 52 - Communicating with Shawn Piel	The Davis Brown Law Firm	40.00
DD HF 5-75 - Notice of Public Hearing	Times Citizen	97.76

Total Regular Payables:1,174.10Total Stamped Warrants:1,565.26

## Drainage District:

86

## **Investigation Report:**

- Friend of Monarch pond landowner reported erosion around Monarch pond outlet structure and siltation from adjoining properties located in NW¼ of Section 24, Township 89 North, Range 21 West.
- Met with friend, visually observed Monarch pond area, and found the following:
  - Erosion of Monarch pond outlet/district tile inlet appears to be solely affecting decorative field stone in area and does not appear to be endangering district facility.
  - Sand washing onto Monarch pond property is from surface water south of railroad tracks and from field to the west (both are within district boundaries).
- Visually searched area along Main tile route downstream (to end of mapped Main tile) and upstream (to Dago Lake) and found the following trees to be within approximately 50' of assumed Main tile route.
  - 20 Maples (less than 6"Ø)
  - 0 1 Maple (5'Ø or larger)
  - 40 Box Elders and Mulberries (less than 12"Ø) in Railroad Right of way
  - 3 Cottonwood (30"Ø or larger)
  - 1 Elm (12″Ø)
  - 5 Elms and Ash (less than 12"Ø)
  - 14 Box Elders and Honeysuckle Brush (less than  $15''\phi$ )
  - 31 Box Elders (20"Ø)
  - 15 Box Elders and Elderberry Brush (less than 6"Ø)
  - 24 Box Elders and Ash (20"Ø)
  - 50 Box Elders and Ash (less than 15"Ø)

Said trees appear to be impeding drainage as there are intakes downstream of Georgetown Road that are full of stagnant water and surrounded by siltation (evidence of overflow).

### Contractor Time and Materials (spent while CGA was on-site):

None as only investigation was performed

### Additional Actions Recommended:

All the trees listed above are the species that typically have major negative impacts on the capacity of district tile. It is CGA's opinion that they already have restricted the drainage the Main Tile and will fully plug it if allowed to continue to grow. Therefore, it is our recommendation that the Main tile route be verified, all trees within 50' of the Main tile downstream of Dago Lake be removed, and the drainage capacity of the Main tile reinstated. It is our opinion that the cost of verifying the Main tile route and removing these trees would be between \$25,000-\$40,000. This cost is low enough that neither a hearing nor an engineer's report would not be required. However, the extent of restriction in the Main tile and appropriate corrective actions cannot be identified until the trees are removed. Therefore, an opinion of probable construction cost cannot be generated for this portion of the recommended work.

Also based on the above, the siltation of concern is carried by surface water between private landowners and is not a district issue.





# Drainage Work Order Request For Repair Hardin County

Date:	4/29/2019	
Work Order #:	W00000252	
Drainage District:	DDs\DD 86 (51114)	
Sec-Twp-Rge:	Qtr Sec:	
Location/GIS:		
Requested By:	Aaron Matthews	
Contact Phone:		
Contact Email:		
Landowner (if different):		
Description: Repair labor, material	DD 86 - Outlet structure on Matthews property probelms	
Repaired By:		Date:
Please reference work	order # and send statement for services to:	Hardin County Auditor's Office Attn: Drainage Clerk 1215 Edgington Ave, Suite 1 Eldora, IA 50627 Phone (641) 939-8111 Fax (641) 939-8245
For Office Use Only		
Approved:		Date:

	CTION ENGINEERING RVATION REPORT	DATE:	4/25
PROJECT NUMBER:	6789,3	DAYS OF WEEK:	SMTW
COUNTY, ROUTE, R	OAD:		
LOCATION: MONACC	1. LAKE	RAIN, 60°, WIND FROM	
DESCRIPTION OF WO NAME, ITEM NO. AN	PRK. AND MATERIAL USED F D LOCATION	OR EACH OPERATION, INC	LUDING CONTRAC
A.M. MIRT WITH AARON	MATTHEWS GEORGE DUN	Ra Co-	
LAKE. HE WAS VERY	CONCERNED ABOUT	£3.	(20)
e watter coming offe		When you've may	DIE TREES 6 \$
OF MONARCH LAKE AND	WASHING SAND IN. ALSO	1	
REACE WATER COMING FR	com Wiest FARM FIELD.	1	
dut THINK WIE NERDED	TO TAKE BON ELDIER, MULBRAY	24 2	
+ CUTTON WOUD OUT CE	ENO OF LAKE 40<12"	BIG MAPLY	TRACS 5'0
	ED FROM DECOLAKE TO CUT		-
	-inti-	Constant -	
	RR		
			<u> </u>
8			
G		12 ELM CO D CORONI	X OE ann
	WEW		
7	w JAACH LAKE	1	
All S.	mon		DEBATIVE FIRLD STONE
INTAKE BOX	u /	F	OR TIME, COURSET FOR
manu	1	1000000	O THE DISTRICT TO
e (j)	BR		
<u></u>	R		TELO STOLE LAKE OUT
X		WANTED TO KNOW IF	
			THE SURFACE WATER
	1010	then IT WASN'T AND WASN'T	3
SURFACE WASHING		THE THE SHOULD BE UPSIZE	
SAND DOWN RRAITCH		THINK HE KNEW WHO PAYS	
To MONARCH		S MORE TREES NIERD TO BE	KEMOURD ALONG 1
LAKE	TO GET RID OF FUTUR	e Koot PROBLEMS	
I Certify that the work desc	ribed in this report was incorpor	ated into this contract unless of	netwise noted.
Observer's Signature:	oab/	Date Prepared:	2 10 10
Reviewed by:		Engineer	
۹ <b>پ</b> یسید د			Date Reviewed
			man were i yes i i and

- /

CONSTRUCTION ENGINEERING OBSERVATION REPORT	DATE:	е <u>е</u> <u>така а</u>
PROJECT NUMBER: <u>6789.3</u> COUNTY, ROUTE, ROAD: <u>DD 86</u> LOCATION:	DAYS OF WEEK: SHEET NO.	<u>S</u> <u>M</u> <u>T</u> <u>W</u> <u>T</u> <u>F</u> <u>S</u> <u>2</u> OF <u>2</u>
DESCRIPTION OF WORK AND MATERIAL USED FOR NAME, ITEM NO. AND LOCATION	EACH OPERATION, INCL	UDING CONTRACTOR/SUI

BUX ELDYR ASH -

8

10520"

BRUSH

(10) < 6 " 250

ECOERDAR

2

(15)(20'

(5)<6"

1

But

FUENCA

BRUSH ELDER BERRY

.

EHICE

STREAM

TILE IS PLUCCED

12" HICK, FUL OF WATER

IN

GEOR	GETOWN	ROAL	0

-

RR

· · · .

I Certify that the work described in this report was incorporated into this contract unless otherwise noted.

Observer's Signature: Reviewed by:

.

Date Prepared:

Engineer

House

(24)@ 20"

(2) 30" WINNWOOD

(50) BOX FUDAR - ASH < 6

 $\mathbf{ }$ 


da

.

TREPS


Date Reviewed

Users/Ryken Standard Forms and Procedures/Company Forms/Construction Engineering Observation Report (1)












LOOKING W. FROM INTAKE



SURFACE dRAINAGE FROM S. RR@ MONARCH LAKE









## LOOKING UPSTREAM FROM S. SIDE RR TO GEORGETOWN ROAD



LOOKING DOWNSTREAM @ RR MAINHINE, SURFACE TUBLE ORAINS INTO DD86 TILE







City STORM SEWER OUTLET



LOOKILG UPSTREAM FROM CITY STORM SEWER OUTLET






# LOOKING DOWNSTREAM FROM TREES








LOOKING dOWNISTREAM FROM SPUR RR










THE REDAIR PHECES discarped






THE HAS BEEN PARTIALLY RUGGED FOR SOMME TIME LOOKING DOWN STREAM, NOTE ALL SEDIMENT SAND BLOWN OUT OF INTAKE
















TREES IN BR PW



